

Originator's Files

CD.06.RES

DATE: January 16, 2007

TO: Chair and Members of Planning and Development Committee

Meeting Date: February 5, 2007

FROM: Edward R. Sajecki

Commissioner of Planning and Building

SUBJECT: Proposed Height Limitations for Vacant Sites Designated

Residential High Density Outside the Urban Growth Centre

RECOMMENDATION: That a public meeting be held at the Planning and Development

Committee to consider proposed amendments to Mississauga Plan as outlined in the report titled "Proposed Height Limitations for Vacant Sites Designated Residential High Density Outside the Urban Growth Centre" dated January 16, 2007 from the Commissioner of Planning

and Building.

BACKGROUND: On September 27, 2006, City Council adopted Official Plan

Amendment (OPA) 58. This amendment added interim residential intensification policies to Mississauga Plan, among other things.

OPA 58 is in full force and effect city-wide, except for two sites which

have been appealed¹.

These interim residential intensification policies protect stable neighbourhoods from inappropriate intensification and direct intensification to the Urban Growth Centre (Appendix 1).

_

¹ The first appeal by Susan Rogers, Townsend, Rogers LLP on behalf of Gemini Urban Design (Cliff) Corp., is for the property known as 2021-2041 Cliff Road located at the north-east corner of North Service Road and Cliff Road. An application has been submitted for this site requesting 48 stacked townhouse units (3.5 storeys in height) and two apartment buildings (33 storeys in height), among other uses. This application was submitted prior to OPA 58 coming into effect and, therefore, is not subject to its provisions. The second appeal is by Adam Brown, Sherman Brown Dryer Karol on behalf of Berkley Homes (Mississauga RD) Inc., for the property known as 1745 Thorny-Brae Place located south of Eglinton Avenue West, east of Mississauga Road. A development application has not been received to date for these lands. The previous development applications to permit detached homes have been closed in 2006 due to inactivity.

Residential development outside the Urban Growth Centre is restricted to a maximum height of four-storeys, unless the district policies specify another height. Proposals to amend Mississauga Plan for increased residential density must be within the intent of the Plan, be based on sound planning principles and enhance the surrounding community. The interim residential intensification policies will eventually be replaced with comprehensive policies that identify the appropriate locations, densities and built forms of residential intensification throughout the City.

The purpose of this report is to propose amendments to Mississauga Plan to allow heights of greater than four-storeys for vacant sites designated Residential High Density outside of the Urban Growth Centre that have gone through the planning process and have demonstrated that heights in excess of four storeys are appropriate. If these amendments are not included in Mississauga Plan, the Draft Mississauga Zoning By-law will be required to restrict vacant sites designated Residential High Density to a maximum of four storeys.

COMMENTS:

There are 26 vacant sites designated Residential High Density I or II outside of the Urban Growth Centre. For 14 of these sites an amendment to Mississauga Plan for an alternative height provision is not proposed in this report. For the remaining 12 sites, this report proposes that the district policies of Mississauga Plan be amended by providing site specific height provisions.

Alternative Height Restrictions Not Proposed

Appendix 2 lists 14 vacant sites that are designated Residential High Density I or II. Thirteen of these sites already have district policies that address the issue of appropriate height and provide an alternative to the general four-storey height restriction.

The last site is in the Applewood Planning District at the north-east corner of Dundas Street East and Haines Road. The site is designated Residential High Density I which permits a Floor Space Index (FSI) of 0.5 to 1.0. The site was rezoned to H-RM7D4 in 1971 (By-law 9045) and has no specific height or unit provisions. An apartment building with an FSI of 0.5 to 1.0 can be achieved in a four-storey built form.

As such, an alternative height restriction is not required to allow the development that would be consistent with the official plan and zoning provisions.

Alternative Height Restrictions Proposed

Appendix 3 lists 12 vacant sites that are designated Residential High Density I or II and the proposed heights for each site. The district policies for these sites should be amended to provide an alternative to the general four-storey height restriction that applies outside of the Urban Growth Centre.

The heights proposed reflect development determined during the processing of planning applications that have been approved by City Council or the Ontario Municipal Board. Some sites are subject to current applications that are requesting additional building heights (see Appendix 3), however, only heights in accordance with approved applications are being recommended at this time.

Central Erin Mills

Five sites are in the Central Erin Mills Planning District and are all within the boundaries of the district's node² where higher density forms and a mix of land uses are envisioned. All five sites are the subject of approved development applications (OZ 098/052 W9, OZ 088/86 W8, OZ 110/85 W11) which resulted in zoning provisions that would allow high density apartments.

The site located at the north-west corner of Plantation Place and Hazelton Place has zoning provisions that specify a height limitation while the other four sites have unit densities specified. The Central Erin Mills district policies should be amended to provide building height policies that reflect the heights and densities determined through the processing of the development applications and adopted by City Council.

² The Central Erin Mills Node is located east of Winston Churchill Blvd and south of Erin Centre Blvd, and includes the High Density properties on the south side of Eglinton Avenue West and at the north-east corner of Eglinton Avenue West and Erin Mills Pkwy. It also includes the hospital at the south-east corner of Eglinton Avenue West and Erin Mills Pkwy.

Clarkson-Lorne Park

There is one site in the Clarkson-Lorne Park Planning District located within the boundaries of the district's node³. The site at the north-east corner of Lakeshore Road West and Walden Circle was considered by OZ 02/014 W2 which resulted in a zoning that permits a seven-storey building. The Clarkson-Lorne Park district policies should be amended to allow a seven-storey building height to reflect the height determined through the processing of the development application and adopted by City Council.

East Credit

Three sites are in the East Credit Planning District. There is no node in East Credit, however, higher density forms are envisioned along major roads, particularly near significant intersections.

The first site is at the south-west corner of Eglinton Avenue West and Creditview Road. The existing zoning on this site permits a 12-storey built form as determined by application OZ 089/20 W6. The East Credit District Policies should be amended to provide building height policies that reflect the density and height determined through the processing of the development application.

Two of the sites are in the vicinity of the intersection of Mavis Road and Eglinton Avenue West. One site is located on the south side of Eglinton Avenue West, west of Mavis Road and was rezoned by application OZ 070/90 W6 which resulted in a zoning that would permit a 16-storey building. The second property is located north of Eglinton Avenue West, west of Mavis Road and was the subject of application OZ 069/85 W6 which resulted in zoning that would permit an apartment building with a density of between 57 and 114 units per hectare (23 to 46 units per acre).

<u>Lakeview</u>

There is one site in the Lakeview Planning District. This site located at the south-east corner of Cawthra Road and Atwater Avenue was subject to application OZ 025/89 W1 and was also the subject of an

³ The Clarkson Lorne Park Node is generally located east of Southdown Road, on the north and south sides of Lakeshore Road West and extends east of Meadow Wood Road.

⁴ The Malton Node is generally located south of Morning Star Drive, north of Etude Drive, west of Darcel Avenue and includes lands west of Goreway Drive. The site mentioned is located north of Morning Star Drive.

Ontario Municipal Board hearing. The resulting zoning permits a height range of 4 to 12 storeys. The existing special site policies establish how the site is to be developed but do not include height provisions. Special Site 4 (Area 4A) of the Lakeview Planning District should be amended to add 4 to 12 storey height provisions consistent with the Ontario Municipal Board decision.

Malton

In the Malton Planning District, there is one site located north of Morning Star Drive on the east side of Goreway Drive. The site is north of the Malton node⁴ in an area of Goreway Drive where several higher density designations exist. It is outside of the LBPIA Operating Area and, as such, is the only vacant site in Malton that would permit high density residential development.

Special Site 4 permits an FSI of 1.6 for this site which is higher than the general FSI provisions for sites designated Residential High Density II in the Malton district policies. The appropriate height was considered as part of application OZ 02/029 W5 which resulted in a seven-storey height provision in the zoning by-law. Special Site 4 of the Malton district policies should be amended to provide building height policies that reflect the height determined through the processing of the development application and adopted by City Council.

Mississauga Valleys

The last site for which a height amendment to Mississauga Plan is proposed is in the Mississauga Valleys Planning District. The site is on the north side of Dundas Street East, west of Cawthra Road and has existing higher density development on the adjacent property to the west. The site was rezoned by application OZ 010/98 W4 to permit a seven-storey and 13-storey building at the same time as the site immediately to the east was rezoned to permit a long-term care facility. The Mississauga Valleys district policies should be amended to provide building height policies that reflect the heights determined through the processing of the development application and adopted by City Council.

Vacant Sites Designated Residential Low and Medium Density

No alternative height restrictions need to be considered for sites designated for Residential Low and Medium Density, as it is implicit in their built form that heights do not exceed four-storeys.

Draft Mississauga Zoning By-law

In the past, the zoning by-laws have not always been amended to conform to the official plan. Zoning was brought into conformity with the Official Plan as development applications were processed. However, Section 26(9) of Bill 51 requires that zoning by-laws be in conformity with the official plan within three years.

The existing zoning by-laws (By-laws 5500, 1227, 65-30, and Oakville By-law 1965-136) are an amalgam of different approaches. In some cases, sites are highly restricted while other sites are given relatively broad rights.

To bring the Zoning By-law into conformity with the Official Plan, a comprehensive Zoning By-law review was initiated in February, 2002. The Draft Mississauga Zoning By-law is simplified, updated and standardizes uses, regulations, definitions and provisions.

As a result of the comprehensive review, the Draft Zoning By-law will recognize the existing height and FSI of built apartments. This combination of height restrictions and FSI means that existing sites will not be allowed additional development as-of-right in the zoning by-law. Because OPA 58 restricts height, an amendment to Mississauga Plan would also be required if a residential building exceeding four-storeys is proposed and the Official Plan has not specified an alternative height.

Vacant sites designated Residential High Density I or II that have not gone through the development application process will be placed in a Development or "D" zone in the Draft Mississauga Zoning By-law. Sites zoned "D" will require a rezoning prior to development being permitted on the site.

The Draft Mississauga Zoning By-law, when approved will implement OPA 58 by restricting the sites outside of the Urban Growth Centre to the existing development on site, to four storeys in height unless Mississauga Plan specifies another height requirement, or by placing the site into a "D" zone.

For lands within the Urban Growth Centre, the Draft Mississauga Zoning By-law will implement OPA 58's minimum three-storey height requirement for residential developments on lands designated Mixed Use, Retail Core Commercial, Mainstreet Commercial and General Commercial by adding a three-storey minimum height provision to the zoning categories that correspond to these designations when they occur within the Urban Growth Centre.

FINANCIAL IMPACT: Not applicable.

CONCLUSION:

OPA 58 limits residential building heights outside of the Urban Growth Centre to a maximum of four storeys unless another height provision has been specified in Mississauga Plan. Mississauga Plan should be amended to recognize vacant sites designated Residential High Density I or II outside of the Urban Growth Centre that have been through the planning process and a building height of more than four storeys has been determined to be appropriate. If these amendments are not made, the Draft Mississauga Zoning By-law will be required to limit the height on these sites to four storeys. These sites would then be required to submit applications to amend Mississauga Plan and the zoning by-law before being permitted to develop residential buildings above a height of four storeys.

A public meeting is required to consider the proposed amendments to residential heights in Mississauga Plan.

- 8 -

ATTACHMENTS: APPENDIX 1: Urban Growth Centre

APPENDIX 2: Vacant Sites Designated Residential High Density:

Alternative Height Restrictions Not Proposed

APPENDIX 3: Vacant Sites Designated Residential High Density:

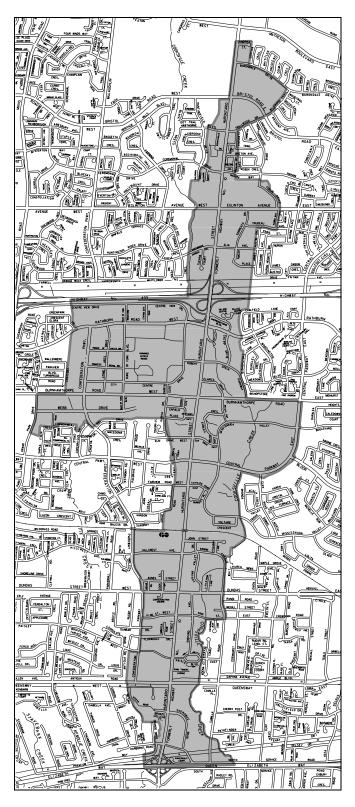
Alternative Height Restrictions Proposed

Original Signed By:

Edward R. Sajecki Commissioner of Planning and Building

Prepared By: Shahada Khan, Planner, Policy Planning

K:\PLAN\POLICY\GROUP\2007 Mississauga Plan\OPA 58\ad_OPA 58_Special Sites.doc



Appendix 1

Urban Growth Centre

Boundaries are approximate and are not intended to define the exact locations except where they coincide with major roads, railways, transmission lines, major watercourses or other bodies of water and other clearly recognizable physical features.

Appendix 2

Vacant Sites Designated Residential High Density: Alternative Height Restrictions Not Proposed

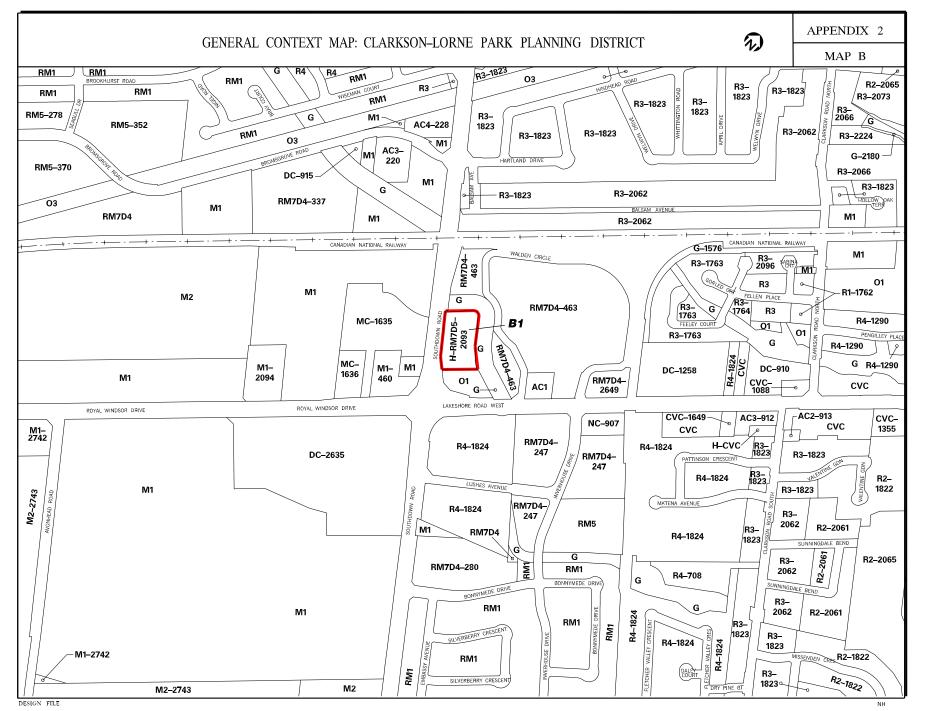
Map ID	Planning District	Ward	General Location	Designation and FSI*	Existing Height Caps	Existing Zoning* (By-law 5500)	Proposed Zoning (Comprehensive Zoning By-law)	Comments
A1	Churchill Meadows	10	SW corner of Tenth Line West and Thomas Street	High Density I (Density 45-138 uph; 18-56 upa)	5 storey maximum	H-RM7D4-2554 5 storey maximum	H-RA2-28 5 storey maximum	Character Area 1, "Community Focus", identifies height restrictions of 3-5 storeys. Lands have been acquired by the City. On the west side of the site a fire station has been developed.
A2	Churchill Meadows	10	South of Thomas Street, west side of Tenth Line West	High Density I (Density 45-138 uph; 18-56 upa)	3-5 storeys	RM5-2726 RM5-2727 (permits street row dwellings)	RM5-45 RM5-46 (permits street row dwellings)	Character Area 1, "Community Focus", permits 3-5 storeys; Special Site 5 permits townhouses. Existing and proposed zoning to allow street townhouses in compliance with special site policies. Lands subject to OPA and ZBLA under file OZ 05/009 W9 which was approved in Sept. 2005. (OPA 39)
A3	Churchill Meadows	10	NE corner of Thomas Street and Tenth Line West	High Density I (Density 45-138 uph; 18-56 upa)	Minimum of 2 storeys, maximum of 5 storeys	A	D	Character Area 1, "Community Focus" identifies a minimum height of 2 storeys and maximum height of 5 storeys, to permit mid-rise and stacked townhouse development.
A4	Churchill Meadows	10	South of Turbine Cres, west of Winston Churchill Blvd	High Density I (Density 45-138 uph; 18-56 upa)	5-8 storeys	A	D	Character Area 1, "Community Focus", identifies a 5-8 storey restriction. Lands subject to a rezoning and draft plan of subdivision application under files OZ 055/95 W10 Phase 3 and T-M94034 W10 Phase 3 to permit stacked townhouse development.
A5	Churchill Meadows	10	South side of Thomas Street, west of Winston Churchill Blvd	High Density I (Density 45-138 uph; 18-56 upa)	5-8 storeys	A	D	Character Area 1, "Community Focus", identifies a 5-8 storey restriction, to permit mid-rise and stacked townhouse development.

Map ID	Planning District	Ward	General Location	Designation and FSI*	Existing Height Caps	Existing Zoning* (By-law 5500)	Proposed Zoning (Comprehensive Zoning By-law)	Comments
A6	Churchill Meadows	10	SW corner of Winston Churchill Blvd and Erin Centre Blvd	High Density I (Density 45-138 uph; 18-56 upa)	Step down from 5-8 storeys	A	D	Character Area 2, "Winston Churchill Blvd Linkage", identifies that heights are to step down from the 5-8 storey heights permitted to the south. Lands subject to a rezoning and draft plan of subdivision applications under file OZ 077/94 W10 Phase 5 and T-M94025 W10 Phase 5 to permit mid-rise apartment development, stacked units and townhouse units.
A7	Churchill Meadows	10	NE corner of Eglinton Avenue West and Oscar Peterson Blvd	High Density I (Density 45-138 uph; 18-56 upa)	8 storeys	A	D	Character Area 4 "Eglinton Avenue Linkage" states that heights are to step down from the 5-8 storey heights permitted to the east. Lands subject to an application for rezoning and draft plan of subdivision under files OZ 077/94 W10 Phase 5 and T-M94025 W10 Phase 3 to permit apartment development.
A8	Churchill Meadows	10	NW corner of Eglinton Avenue West and Winston Churchill Blvd	High Density I (Density 45-138 uph; 18-56 upa)	8 storeys	A	D	Character Area 3 "Primary Community Gateway", permits building heights to a range of 5-8 storeys with the greatest heights to occur at the intersection of Eglinton Avenue West and Winston Churchill Blvd. Applications subject to an Official Plan Amendment, Rezoning and Draft Plan of Subdivision applications to, among other things, increase the density and height of proposed apartment development on the north-west corner of Eglinton Avenue West and Winston Churchill Blvd to: a) a maximum density up to 247 uph (100 upa); b) a maximum height of 16 storeys.

Map ID	Planning District	Ward	General Location	Designation and FSI*	Existing Height Caps	Existing Zoning* (By-law 5500)	Proposed Zoning (Comprehensive Zoning By-law)	Comments
B1	Clarkson Lorne-Park	2	North of Lakeshore Road West, east of Southdown Road	High Density II FSI 1.0-2.5	18 storeys	H-RM7D5-2093 18 storey	H-RA4-23 18 storeys	Within Node Special Site 18 policies limit height to a
C1	Creditview	6	SW corner of Creditview Road and Melia Drive	High Density I FSI 0.5-1.0	7-18 storeys	maximum H-RM7D4-2676 Up to 18 storeys	H-RA4-43 Up to 18 storeys	maximum of 18 storeys and FSI to 4.5. Special Site 5 restricts height to 7-18 storeys.
D1	Port Credit	1	SW corner of Hurontario Street and Park Street East	High Density I FSI 1.0-1.8	10 storeys	P	D D	Character Area "Central Residential" allows for a maximum of 10 storeys between Anne Street and the west side of Hurontario Street.
D2	Port Credit	1	SE corner of Hurontario Street and Park Street East	High Density I FSI 1.8-2.6	10 storeys	H-R4	D	Special Site 4 policies limit height to a maximum of 10 storeys and FSI to 1.8-2.6. Site within Character Area "Central Residential".
E1	Streetsville	11	North side of Tannery Street, west of Canadian Pacific Railway	High Density I FSI 1.0-1.8	6 storeys	H-R5-515 R5-515 4-6 storeys	RA2-25 RA2-26 4-6 storeys	Special Site 1 restricts height to 3-6 storeys. Current application OZ 02/053 W6, T-M03006 W6, approved draft plan of subdivision on October 27, 2005. Maximum 298 apartment units, maximum height of 6 storeys.
						R5-516 (community centre)	RA2-26 (community centre)	Existing and proposed zoning for a community centre at the SE portion of the site.
						F-517 (conservation purposes)	G1 (conservation purposes)	
F1	Applewood	3	NE corner of Dundas Street East and Haines Road	High Density I FSI 0.5-1.0	General 4 storey cap to apply	H-RM7D4 No height provision	H-RA1-1 4 storey maximum	No district policies or zoning special section provisions address height.

^{*} FSI – floor space index, ** uph – units per hectare; upa – units per acre

APPENDIX 2 GENERAL CONTEXT MAP: CHURCHILL MEADOWS PLANNING DISTRICT MAP A R3-7697 R4(12)-2344 RM1-7 RM2-353 2347 RM2-2351 R4(12)-H-R3-1700 R4(12)-2349 R5-1696 R4(12)-2344 H-R4(12)-2344 RM1-2347 R4(12)-2349 CONTROL CONTRO DC-2493 R5-1695 RM1-2347 R4-2345 01 R5-1696 R4- 2344 RM5-2348 R5-1696 2340 R4(12)-23 R4-2344 2348 H_R4(12_2344 RM5-2348 (to RM5-272 RM5-1694 RM5-2348 **A2** RM2 2356 R5-1695 R5-1696 0R4(12)-2344 sk# R4-2345 RM5-1694 R4-2345 RM5-2053 R3-1698 DC-1444 R4(12)-2344 RM1-2347 R4(12)-2353 R5-2371 RM2-2555 RM2-2356 A5 RM1-2355 THOMAS STREET 84LA DRIVE R41121-2944-R4-2345 ARM2-AC4 2124 RM2-2133 RM2-2356 → BM2-2356 2133 RM2-2133 G BM5-2250 RM5-2249 RM2-2133 R4-2345 R3-1343 H-RM5-1694 H-RM1-2355 01 R4-2345 2345 2345 01 R4-2345 R4-2345 R4 01 R5_2371 RM2-2356 R4-2345 RM2-2356 R4-2345 MALTON RM1-2347 (R4(12) -2344) R4(12)-2344 R3-1343 -R4(12)-2344 RM1-2347 ✓ RM2–2356 H-R3-1700 R4(12)-2344 R4-2345 RM5-1694 A R3-1343 R3-1343 RM1-2347 B3-1343 2347 AR4-2345 RM1-2355 R3-1343 R4(12)-R4(12)-2349-2344 RM1 R3-1343 RM2-2351-R4-2345 AR3-1343 R3-1343 RM1-2347 R4(12)-2626 R5-2350 -R4(12)-2344 R5-1696 RM1-2690 RM1_2347 R5-1695 R5-2350-R3-1343 - R4(12)-2349 RM1-2347 R4(12)-2626 R4(12)-2349 RM5-2370 RM5-2370 AH-R3-R4(12)-2626 2350 H-B3-R4(12)-H_R4(12)_2349 R3-1343 R4(12)-2626 RM5-2370 01 RM1-2355-R3-1700 R5-1695 R5-2350 R3-1700 BM5-2370 R4(12)-2349 R4(12)-2626 - R4(12)-2349 -R4(12)-2689 RM1 2347 RM1-2347 R5-R4(12)-2349 1695 R3-1700 R4(12)-2349 R4(12)-2349 RM2-2351 R4(12)-2349) B5-2350 R4(12)-2689-J R4(12)-2626 R4(12)-2349 R4(12)-2626 R5-1695 RM5-2369-RM2-2351 RM2-2199 AR4(12)-2626 RM5-1694 R4-2345 -DC-2677 R4/12\-2349-R4(12)-2349 R4(12)-2626 RM5-2369 RM2-2351 R4(12)-2626 RM5-2369 RM5-2200 01 ERIN CENTRE BOULEVARD G-2601 R4(12)_2349 R4(12)-2624 R4(12)-2349-RM5-1694 R4(12)-2626 R5-23507 RM5-2678 R4(12)-2624 R4(12)-2624 R4(12)-2624 RM2-2199 01 R4(12)-2626 R5-2350 R4(12)-2349 R3-1698 AC6 R4(12)-2349 95 RM2 R4(12)-2349 01 6 R4(12)-2349 2351 01 R4(12)-2627-R4(12)-2349 RM7D4 RM2-2351 -R4(12)-2349 01 RM5-2547 R5-2350 R4(12)-2349 H_R4(12)_2349 RCL1-2438 RM5-2632 AZ_R4-2345 RM2-2351 2349 R5-2350 R5-2350 R4(12)-2349 R4(12)-2633 A6 BM7D5-2546 A-R4(12)-2349 R5-2350 R5-2350 O1 HAZELTON PLACE RM2-2351 HAZELTON PLAC DC-1534 RM2-2351 R4(12)-2349 RM2-2351 R4(12)-2349 R4(12)-2349 R4-2345 RM5-2369 01 R5-2350 R5-2350 R5-2350 R5-2350 DC-2373 R5-2350 DC-2439 BM2-2351 RM2-2351 A8 RM2-2351 RM2-2351 R5-2350 RM1-2355 RM5-2369 -RM1-2355 RM2-A7 RM7D4 2351 RM5-2622 RM5-2622 BM5-2622 DC-RM5-2622 DC-2439 RM5-2369 RM5-2621 RM5-2621 RM5-2621 EGLINTON AVENUE WEST EGLINTON AVENUE WEST



APPENDIX 2 GENERAL CONTEXT MAP: CREDITVIEW PLANNING DISTRICT **W** MAP C PB1 PB1 R3-1321 McCONNELL ROAD PB1 PB1 HIGHWAY 403 PB1 HIGHWAY 403 PB1 HIGHWAY 403 R3 RM1-R3-1221 1215 BEACON LANE PB1 R3-1143 RM1-978 SAWGRASS COURTY SAWGRASS CRESCENT RM1-PB1 978 R3-1143 R4-1180 R4-1180 Α R3-Α RM5-999 RM1-972 RM5-999 RM5-973 R3 976 01 RM5-984 DEER RUN R3-976 R4-1180 R3 RM5-999 R4-1180 01 RM5-998 R4-1180 R4-1180 R4-1180 SAWGRASS CRESCENT 01 RM5-RM5-984 RATHBURN ROAD WEST G RM5_999 998 RM5-998 RATHBURN ROAD WEST RATHBURN ROAD WEST R3-975 RM5-R3-970 G DC-974 1179 G RM5-984 G FMX R4-1429 RM1-R3 ASTRADA HEIGHTS 977 RM1-997 01 R3-983 R3-975 R4-1429 œ, RM1-978 C1 RM1-978 RM5-973 RM5-973 RM5-RM1-977 01-2713 RM1-997 01 984 R3-975 H-RM7D4-2676 RM1-ANIS 999 RM1-977 R3-975 HAMPSTEAD CRT RM7D4-RN1 978 RM7D5-1178 \ag1 1189 R3-1188 R3-983 DEER RUN RM1-972 970 R3-983 R3-983 RM1-978

RM1-996

BLACK WILLOW CRT

SHAGBARK CRESCEN

RM1-997

RM1-997 RM5-999

01

Α

DC-1187

BURNHAMTHORPE ROAD WEST

01-2713

LE STATION

RM1-978

R3-983

LUCERNE CRES

RM5-984

WHISPERING WOOD DRIVE

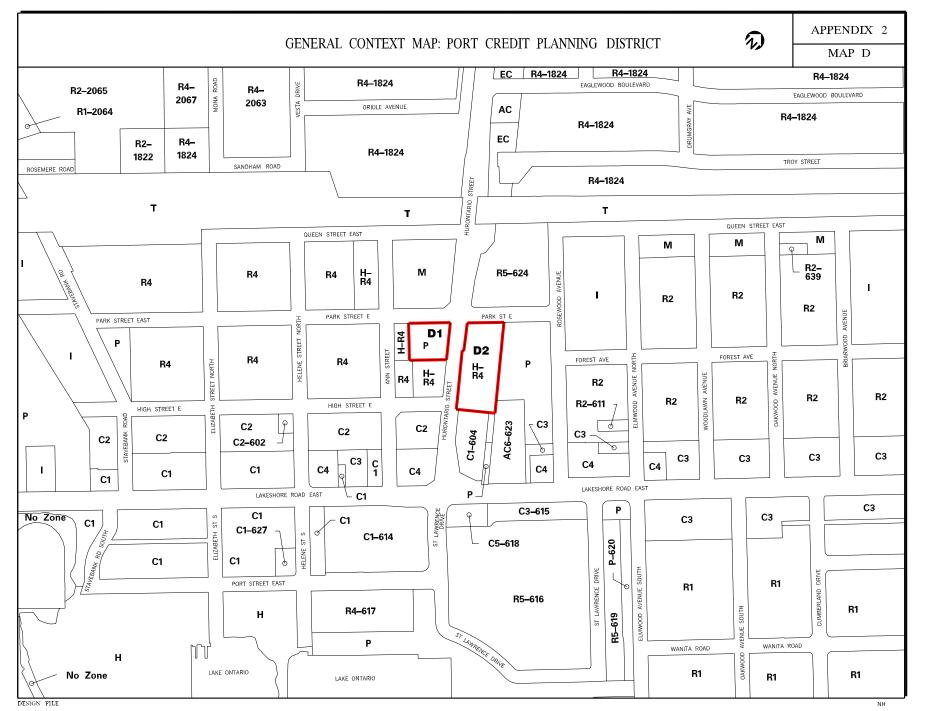
RM5-973

R3-975

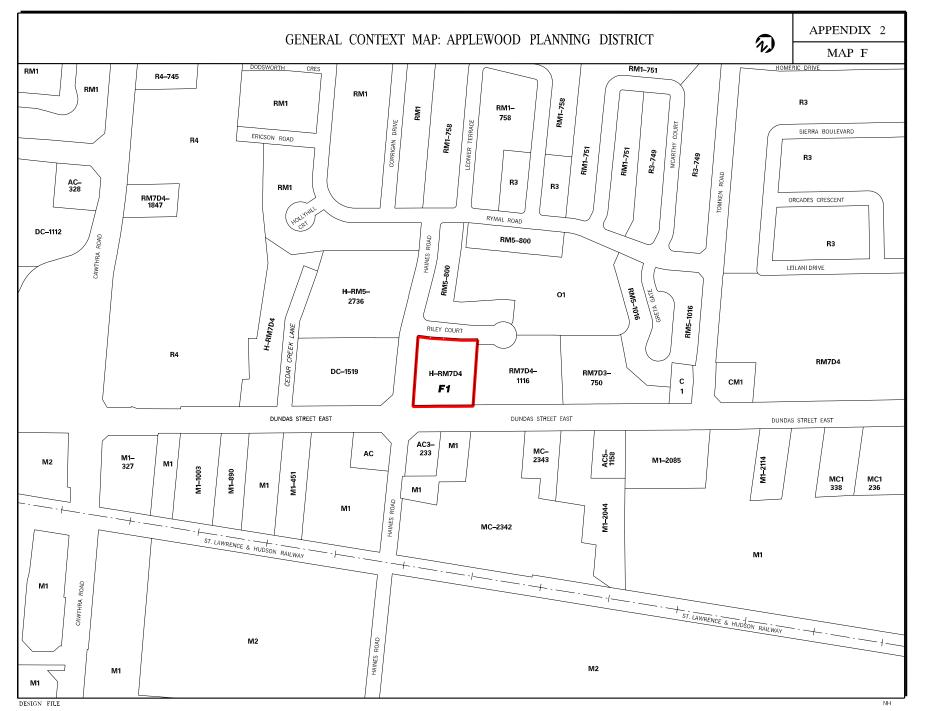
RM5-973

R4-971

RM5-973



APPENDIX 2 GENERAL CONTEXT MAP: STREETSVILLE PLANNING DISTRICT MAP E ✓ RM7D4–1070 _M1 RM2 9 2675 RN15-1069 R3-523 528 R2 R5-1605 R3 R2 R R3 R4(12) M1-513 R2 G RM5_1069 os R4-528 R4 R4 DC-1071 S R3-522 M1 SIBERRY ROAD TR4 M1 RIVER ROAD HENRY STREET R3 G RM1 R3 R5– TR4 ∇ 531 R2 R3 F HARGOOD PLACE ELLEN STREET R2 R3 RM1 F-505 TR4 R4-524 R5-535 RM1 C1 RM1 RUTLEDGE HOAD R3 -os R2 R3 BEEJAY COURT R3-509 TR4-R3 M1 RM1 M₁ ONTARIO COURT G ONTARIO ST WEST R4-1 RM1 R3-509 R3 TR4 TR4 RM1 R3 01 F-505 R4-503 н RM1 MARZIPAN COURT R4-3 R2 G-1366 R3 R3 RM1 TR4 C1 TR5 R5-530 R3-1461 R2 R4-2A C1 R2 R5 s JOYCELYN DRIVE G 517 R2 G-1366 R3 R2 C2 H-R5-R2 R2 515 C1 R2 KERR S R3 R5-515 M1 R4-519 s н F-517 C1 C1 516 Z WATER STREET R5-R5-525 TANNERY STR R2 514 TR5 C1 os M1 R2 R4-534 MAIDEN LANE M2 MAIDEN LANE M2 C1 S R5 R2 R2 R4-532 R4-TR5 PEARL STREET TR5 532 R3 M2 MAIN STREET WYNDHAM STREET C1 M2 H-R4-C1 TR5 R2 MILL STREET R2 R4-533 R4-2A M2 M1 R4-2052 TR5 TR5 F C1 R 5 TURNEY DRIVE THOMAS STREET H [⊥] R2–520 R3-1503 R3-1503 M 1 R5-R3 R3 M2 TR5 C1 F R4-521 1696 DESIGN FILE



Vacant Sites Designated Residential High Density: Alternative Height Restrictions Proposed

Appendix 3

Map ID	Planning District	Ward	General Location	Designation and FSI*	Proposed Special Site Height Cap	Existing Zoning** (By-law 5500)	Proposed Zoning (Comprehensive Zoning By-law)	Comments
A1	Central Erin Mills	8	SW corner of Eglinton Avenue West and Glen	High Density II	25 storeys	RM7D5-1552	RA5-34	Within Node
			Erin Drive	FSI 1.0-2.5		No height provision. Number of units permitted on site 114-247 uph; 46-100 upa.	25 storeys	OZ/88/86 W8 (approved)
A2	Central Erin Mills	8	SE corner of Eglinton Avenue West and Glen	High Density II	25 storeys	RM7D5-1553	RA5-22	Within Node
			Erin Drive	FSI 1.0-2.5		No height provision. Number of units permitted on site 114-247 uph; 46-100 upa.	25 storeys	OZ/88/86 W8 (approved)
A3	Central Erin Mills	8	SW corner of Eglinton Avenue West and Erin	High Density II	25 storeys	RM7D5-1551	RA5-34	Within Node
			Mills Pkwy	FSI 1.0-2.5		No height provision. Number of units permitted on site 114-247 uph; 46-100 upa.	25 storeys	OZ/88/86 W8 (approved)
A4	Central Erin Mills	9	NW corner of Plantation Place and Hazelton Place	High Density II	17 storeys	RM7D5-2546	RA4-31	Within Node. Special Site 3 does not specify heights. Height
				FSI 1.0-2.5		17 storey maximum	17 storeys maximum	restricted to 17 storeys in existing and proposed zoning.
								OZ/98/52 W9 (approved)
A5	Central Erin Mills	11	NE corner of Eglinton Avenue West and Erin	High Density II	25 storeys	RM7D5-1551	RA5-34	Within Node
			Mills Pkwy	FSI 1.0-2.5		No height provision. Number of units permitted on site 114-247 uph; 46-100 upa.	25 storeys	OZ/110/85 W11 (approved)

Map ID	Planning District	Ward	General Location	Designation and FSI*	Proposed Special Site Height Cap	Existing Zoning** (By-law 5500)	Proposed Zoning (Comprehensive Zoning By-law)	Comments
B1	Clarkson Lorne-Park	2	NE corner of Lakeshore Road West and Walden Circle	High Density I FSI 1.2	7 storeys	RM7D4-2649 7 storeys	RA2-34 7 storeys	Special Site 16 exists for this site but does not specify height. The height specifications are to be added. Within Node OZ/02/014 W2 (approved) New application OZ/06/029W2 was submitted on December 22, 2006. This application requests an FSI 2.33, 246 uph (100upa), height of 8 storeys, 140 units maximum. This application is not yet considered complete by staff and has not been circulated for staff comment.
C1	East Credit	6	SW corner of Eglinton Avenue West and Creditview Road	High Density I FSI 1.0-1.5	12 storeys	RM7D5-2244 12 storey maximum	RA3-28 12 storeys	OZ/89/20 W6 (approved)
C2	East Credit	6	SW corner of Eglinton Avenue West and Mavis Road (portion of site)	High Density I FSI 1.0-1.5	16 storeys	RM7D4-2537 16 storey maximum	RA4-28 16 storeys	OZ/70/90 W6 (approved) Information report to Planning and Development Committee on January 8, 2007. Proposal for 18 to 24 storeys along Eglinton Avenue West, 13 to 19 storeys along Mavis Road.
C3	East Credit	6	North of Eglinton Avenue West, west of Mavis Road	High Density I FSI 3.4 maximum	18 storeys	RM7D5-1784 No height provision. Number of units permitted on site 57 uph to 114 uph (23-46 upa).	RA4-44 18 storeys	Special Site 5 already exists for this site. The height specifications are to be added. OZ/69/85 W6 (approved) Site plan SP 05/265 W6 near approval – various heights with 13 storeys the highest.

Map ID	Planning District	Ward	General Location	Designation and FSI*	Proposed Special Site Height Cap	Existing Zoning** (By-law 5500)	Proposed Zoning (Comprehensive Zoning By-law)	Comments
D1	Lakeview	1	SE corner of Cawthra Road and Atwater Avenue	High Density II FSI 1.1-1.8	4-12 storeys	RM7D5-2013 4-12 storeys	RA3-14 4-12 storeys	Special Site 4 already exists for this site. A height cap of 4 -12 stories will be added for Area 4A of Special Site 4.
E1	Malton	5	North of Morning Star Drive, east of Goreway Drive	High Density II FSI 1.6	7 storeys	RM7D5-2723 7 storeys	RA2-47 7 storeys	OZ/25/89 W1 (approved) Special Site 4 already exists for this site. The height specifications are to be added.
F1	Mississauga Valleys	4	North of Dundas Street East, west of Cawthra Road	High Density I FSI 0.9-1.4	7 storeys and 13 storeys	RM7D5-2604 7 storeys and 13 storeys	RA4-26 7 storeys and 13 storeys	OZ/02/029 W5 (approved) OZ/10/98 W4 (approved)

^{*} FSI – floor space index, ** uph – units per hectare; upa – units per acre

